Environment and Natural Resources Trust Fund 2020 Request for Proposals (RFP)

Project Title:	ENRTF ID: 208-F
Prairie to the People: Habitat Restoration and Education	
Category: F. Methods to Protect, Restore, and Enhance Land, Water, and	Habitat
Sub-Category:	
Total Project Budget: \$ 441.128	
Proposed Project Time Period for the Funding Requested: <u>June 30, 202</u>	3 (3 yrs)
Summary:	
Prairie to the People is a community-based restoration initiative that will perma green spaces into native prairie and pollinator habitat within Fergus Falls, Minr-	•
Name: Dane Huinker	
Sponsoring Organization: Wildlife Forever	
Job Title: Conservation Program Manager	
Department:	
Address: 5350 Hwy 61 N Suite 7	
White Bear Lake MN 55110	
Telephone Number: (763) 253-0222	
Email dhuinker@wildlifeforever.org	
Web Address: www.wildlifeforever.org	
Location:	
Region: Central	
County Name: Otter Tail	
City / Township: Fergus Falls	
Alternate Text for Visual:	
Aerial map identifying 79 potential restoration sites on on public property within	the Fergus Falls city limits.
Funding Priorities Multiple Benefits Outcomes	(nowledge Base
Extent of Impact Innovation Scientific/Tech Basis	
	TOTAL %
Capacity Readiness Leverage	101AL70

Page 1 of 14 05/12/2019 ENRTF ID: 208-F



Environment and Natural Resources Trust Fund (ENRTF) 2020 Main Proposal Template

PROJECT TITLE: Prairie to the People™: Habitat Restoration and Education

I. PROJECT STATEMENT

Prairie to the People is a community-based restoration initiative that will permanently restore underutilized municipal green spaces into native prairie and pollinator habitat. The city of Fergus Falls, MN has identified 60 total acres within city limits for native prairie restoration. LCCMR funding would directly support the permanent restoration of multiple sites.

Project details include site preparation, local ecotype seeding and a community engagement and outreach program. Additional outcomes include the development of a *Prairie City Implementation* and Management *Protocol* to ensure long-term success. The impacts of this project will be two-fold. First, restored prairies will provide ecological impacts including diverse pollinator habitat, improved surface water quality though soil stabilization, and improved ground water quality through infiltration and storage. Secondly, we will engage the community with conservation education by hosting volunteer work events to maintain project sites and educate youth about prairie conservation. Signage will be created and posted at restoration sites to educate visitors about the program and benefits to wildlife, water quality and how to implement prairie conservation best practices.

This project has tremendous local support and will be implemented in conjunction with the Fergus Falls Mayor's Office, Fergus Falls City Council, Fergus Falls Natural Resource Advisory Council, United Prairie Foundation, Prairie Wetland Learning Center, the U.S. Fish and Wildlife Service, the MN DNR and others. Locations are highly visible, publicly owned green spaces, ideal locations for public engagement. In addition to local ecotype seeding, the most visible sites will be supplemented with native plugs grown by Fergus Falls' very own Prairie Wetlands Learning Center. We will include students and community groups to help maintain project sites, providing them with a sense of ownership and involvement. By working collaboratively with community leaders and restoration specialists, we aim to restore habitat and create a model framework and *Prairie City Implementation Protocol* benefiting pollinators, wildlife, and ecosystem health and community sustainability.

To maintain long-term sustainability of project sites, a *Prairie City Implementation and Management Protocol* will be developed with restoration experts and community leaders for guidance on site selection, management and maintenance. This guidance will also enable future leaders and other stakeholders access to a framework for adoption in other communities. Protocol documents will include the site preparation needs, planting recommendations and community engagement resources to educate and create public awareness.

The mission of *Prairie to the People™* is, "Building stronger communities through integrated prairie habitat, conservation best practices and civic leadership." The program was created out of need to make prairie common again in a region where less than 1% of its original range remains, due to urban development and agricultural land use. This fragmentation has resulted in the drastic reduction and endangerment of wildlife and pollinators that still depend on prairie ecosystems for survival. This model program has tremendous scalability in Fergus Falls and communities throughout Minnesota. Educating youth and others on the project benefits will also enhance greater adoption of prairie and pollinator friendly practices. Through civic leadership and permanently restoring underutilized community spaces into prairie habitats, conservation best practices will become mainstream, creating significant ecological benefits to fish, wildlife and the public.

1



Environment and Natural Resources Trust Fund (ENRTF) 2020 Main Proposal Template

II. PROJECT ACTIVITIES AND OUTCOMES

Activity 1 Title: Prairie Restoration (Up to 79 city owned sites totaling 60 acres)

Description: Step 1: Remove trees, shrubs, and non-native grasses and forbs. Step 2: Prescribed burns will be conducted to remove biomass. All sites will be burned annually to increase native species dominance and discourage woody and non-native encroachment. Burns will be conducted by a certified contractor. The MN DNR will develop the burn plans. Step 3: Native seeding and plug planting to establish diverse prairie vegetation.

ENRTF BUDGET: \$342,600

Outcome	Completion Date
1. To ensure successful establishment of the pollinator habitat, pressure from non-native vegetation needs to be removed.	07/01/2021
2. Conduct annual prescribed burns on each site.	06/01/2023
3. Drill/Broadcast/plant local ecotype seed mixes and plugs.	06/01/2022
4. Host volunteer events to engage youth and community to plant plugs.	07/01/2022

Activity 2 Title: Youth and Community Education

Highly visible sites within the city will be selected to incorporate volunteer engagement in the planting and maintenance of the restored prairie ecosystem. The Prairie Wetland Learning Center will be a key partner in organizing the "hands-on" learning experience.

ENRTF BUDGET: \$88,528

Outcome	Completion Date
1. Create unique kiosks and signage to educate the community about the program and ways	07/01/2021
to get involved.	
2. Host youth and community engagement events in partnership with the Prairie Wetland	07/01/2022
Learning Center to provide on-the-ground education and outdoor classroom activities.	

Activity 3 Title: Implementation and Long-Term Management Plan Guidelines

Work with the city to establish sustainable long-term maintenance and expansion protocols. To include prescribed burn/mowing schedules as well as restoration instructions for future expansion.

ENRTF BUDGET: \$10,000

Outcome	Completion Date
1. Create a Prairie City Implementation and Management Protocol to inform long-term	06/30/2023
maintenance of restoration sites.	

III. PROJECT PARTNERS AND COLLABORATORS:

Dane M. Huinker, Wildlife Forever Conservation Program Manager, will serve as project manager. He will be responsible for all reports and deliverables. Chris Johnson, Wildlife Forever Accountant, will serve as project support.

IV. LONG-TERM IMPLEMENTATION AND FUNDING:

The city of Fergus Falls and community partners will be taking on the long-term maintenance of the project. The city leaders not only value the ecological and aesthetic benefits of restoration but also the economics of turning heavily maintained monoculture green spaces into prairie. Frequent mowing, fertilizer and pesticide applications are costly and unnecessary with a restored prairie system. The work done under Activity 3 will provide the framework for the long-term maintenance and expansion of the project. We will work with city leaders to form a management plan to include maintenance schedules for prescribed burning and weeding as well as future expansion. The project does not need additional investment other than funding requested from the ENRTF to be completed.

2

Attachment A: Project Budget Spreadsheet Environment and Natural Resources Trust Fund

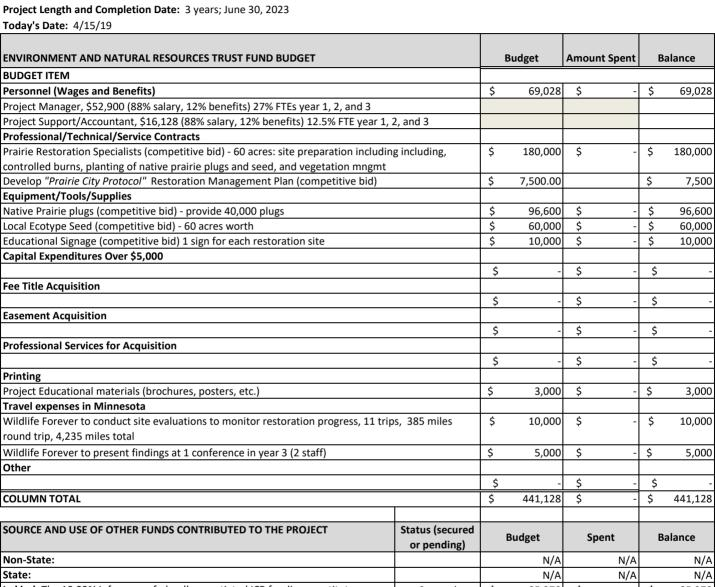
M.L. 2020 Budget Spreadsheet

Legal Citation:

Project Manager: Dane Huinker

Project Title: Prairie to the People™: Habitat Restoration and Education

Organization: Wildlife Forever Project Budget: \$441,128



TRUST FUND

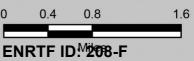
Non-State:		N/A	N/A	N/A	
State:		N/A	N/A	N/A	
In kind: The 19.33% inforegone federally negotiated ICR funding constitutes	Secured	\$ 85,270	\$ -	\$ 85,270	
Wildlife Forever's cost share to the project					
In kind: Volunteer hours spent planting plugs, weeding and other restoration	Pending	\$ 24,000	\$ -	\$ 24,000	
activities (1,200 hours x \$20/hr)					
Other ENRTF APPROPRIATIONS AWARDED IN THE LAST SIX YEARS	Amount legally				
Other ENRIP APPROPRIATIONS AWARDED IN THE LAST SIX TEARS	obligated but	Budget	Spent	Balance	
	not yet spent				
	N/A	N/A	N/A	N/A	



<u>Prairie to the People™: Habitat Restoration and Education</u>

79 Potential Project Site Locations Page 5 of 14





Attachment C: Template

Environment and Natural Resources Trust Fund

M.L. 2020 Acquisition/Restoration Parcel List Spreadsheet

Project Title: Prairie to the PeopleTM: Habitat Restoration and Education

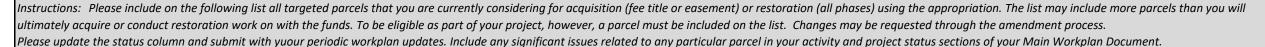
Legal Citation: Staff will update the legal citation upon work plan approval by the LCCMR following the MN Legislative Session.

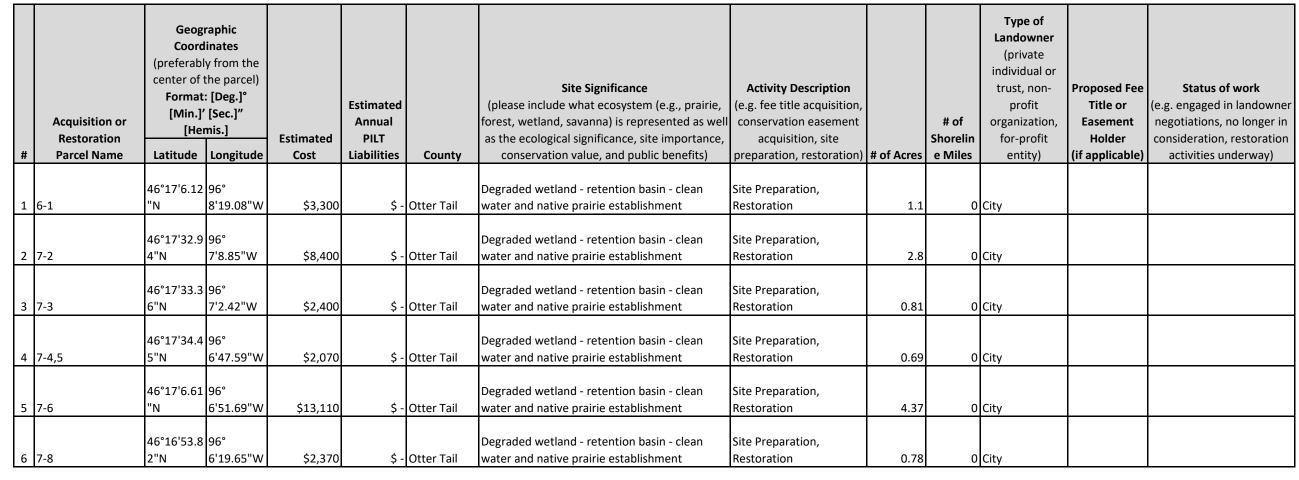
Project Manager: Dane Huinker **Organization:** Wildlife Forever

College/Department/Division: Non-profit M.L. 2020 ENRTF Appropriation: \$441,128

Project Length and Completion Date: 3 years, June 30, 2023

Today's Date: 4/15/19





Page 6 of 14 05/12/2019 ENRTF ID: 208-F



		46°16'47.1	96°				Degraded wetland - retention basin - clean	Site Preparation,					
7	7-9	3"N	6'23.16"W	\$3,660	\$ -	Otter Tail	water and native prairie establishment	Restoration	1.22	0	City		
							·						
		46°16'54.9	96°				Degraded wetland - retention basin - clean	Site Preparation,					
8	7-10	8"N	6'11.80"W	\$1,500	\$ -	Otter Tail	water and native prairie establishment	Restoration	0.5	0	City		
		46°16'35.8	96°				Degraded wetland - retention basin - clean	Site Preparation,					
9	7-12	8"N	6'9.56"W	\$7,900	\$ -	Otter Tail	water and native prairie establishment	Restoration	2.66	0	City		
		46°16'31.8	96°				Degraded wetland - retention basin - clean	Site Preparation,					
10	12-13	9"N	6'12.79"W	\$2,070	\$ -	Otter Tail	water and native prairie establishment	Restoration	0.65	0	City		
		46°16'36.0	96°				Degraded wetland - retention basin - clean	Site Preparation,					
11	12-14	2"N	5'28.26"W	\$720	\$ -	Otter Tail	water and native prairie establishment	Restoration	0.24	0	City		
		46°16'26.8					Degraded wetland - retention basin - clean	Site Preparation,					
12	12-15	0"N	5'18.40"W	\$7,050	\$ -	Otter Tail	water and native prairie establishment	Restoration	2.35	0	City		
		46°16'26.8					Degraded wetland - retention basin - clean	Site Preparation,					
13	12-16	0"N	5'18.40"W	\$3,690	\$ -	Otter Tail	water and native prairie establishment	Restoration	1.23	0	City		
		46°16'8.08					Lawn - Maintained monoculture converted to	Site Preparation,		_			
14	12-17	"N	4'46.33"W	\$300	Ş -	Otter Tail	native prairie	Restoration	0.1	0	City		
1	l	46°15'57.0		4		L	Degraded wetland - retention basin - clean	Site Preparation,					
15	12-19	5"N	4'37.97"W	\$3,450	Ş -	Otter Tail	water and native prairie establishment	Restoration	1.15	0	City		
		4604616.50	0.00					c 5					
1.0	12.20	46°16'6.52		ć 4 200	ć	Otton Tail	Degraded wetland - retention basin - clean	Site Preparation,	1.46	0	C:L.		
16	13-20	"N	4'15.68"W	\$4,380	\$ -	Otter Tail	water and native prairie establishment	Restoration	1.46	U	City		
		46°16'23.7	06°				Degraded wetland - retention basin - clean	Sita Branaration					
17	13-21	46 16 23.7 2"N	3'38.13"W	\$2.160	ċ	Otter Tail		Site Preparation,	0.72	0	City		
1/	13-71	∠ IN	2 20.12 W	\$2,160	ş -	Otter Tall	water and native prairie establishment	Restoration	0.72	U	City	-	
		46°16'13.3	96°				Degraded wetland - retention basin - clean	Site Preparation,					
1Ω	13 - 22	40 10 13.3 4"N	3'33.85"W	\$16,710	Ċ.	Otter Tail	water and native prairie establishment	Restoration	5.57	Λ	City		
10	13 - 22	46°17'2.25		710,710	- ڊ	Otter rail	Lawn - Maintained monoculture converted to	Site Preparation,	5.57	U	City		
19	9-23	"N	3'5.37"W	\$9,660	ς.	Otter Tail	native prairie	Restoration	3.22	n	City		
	J 2J	14	3 3.37 VV	73,000	- ر	otter ran	native prante	nestoration	3.22	J	City		
		46°17'29.4	96°				Degraded wetland - retention basin - clean	Site Preparation,					
20	9-27	3"N	3'51.11"W	\$1,770	ς.	Otter Tail	water and native prairie establishment	Restoration	0.59	n	City		
۳		1	5 5 1.11 VV	Ψ±,,,,	<u> </u>	otter run	Tate. and native prairie establishment		0.55		,	1	
		46°16'59.2	96°				Degraded wetland - retention basin - clean	Site Preparation,					
21	9-28	8"N	3'50.51"W	\$1,110	Ś-	Otter Tail	water and native prairie establishment	Restoration	0.37	0	City		
ㄸ	1	٠٠,	- 55.51 77	7 - , 0	7	- 110. Tuli	and name prame conditioning	1	0.57		1		1

		46°17'0.45					Degraded wetland - retention basin - clean	Site Preparation,				
22	9-29	"N	3'40.92"W	\$660	Ş -	Otter Tail	water and native prairie establishment	Restoration	0.22	0	City	
		46°17'10.4	96°				Degraded wetland - retention basin - clean	Site Preparation,				
23	9-30	1"N	3'36.10"W	\$1,440	\$ -	Otter Tail	water and native prairie establishment	Restoration	0.48	0	City	
				<i>+</i> = <i>/</i> · · · ·	тт		, , , , , , , , , , , , , , , , , , ,				,	
		46°17'4.80	96°				Degraded wetland - retention basin - clean	Site Preparation,				
24	9-31	"N	4'15.51"W	\$3,300	\$ -	Otter Tail	water and native prairie establishment	Restoration	1.1	0	City	
	0.00	46°16'59.3		4500		O	Degraded wetland - retention basin - clean	Site Preparation,	0.22	•	<u> </u>	
25	9-32	6"N	4'12.05"W	\$690	Ş -	Otter Tail	water and native prairie establishment	Restoration	0.23	0	City	
		96°	96°				Degraded wetland - retention basin - clean	Site Preparation,				
26	9-33		2'52.65"W	\$3,630	\$ -	Otter Tail	water and native prairie establishment	Restoration	1.21	0	City	
				. ,	· ·		·				,	
		46°17'42.8	96°				Degraded wetland - retention basin - clean	Site Preparation,				
29	2-34	8"N	7'17.61"W	\$1,080	\$ -	Otter Tail	water and native prairie establishment	Restoration	0.36	0	City	
		46°17'44.9		4- 4-0		a = 11	Degraded wetland - retention basin - clean	Site Preparation,				
30	2-35	6"N	6'57.24"W	\$7,470	Ş -	Otter Tail	water and native prairie establishment	Restoration	2.49	0	City	
		46°18'12.0	96°				Degraded wetland - retention basin - clean	Site Preparation,				
31	2-37	2"N	6'7.89"W	\$14,580	Ś -	Otter Tail	water and native prairie establishment	Restoration	4.86	0	City	
				7 = 1,000	<u></u>		, and the second					
		46°18'19.3	96°				Degraded wetland - retention basin - clean	Site Preparation,				
32	2-40	7"N	6'0.07"W	\$4,230	\$ -	Otter Tail	water and native prairie establishment	Restoration	1.41	0	City	
		46°18'30.1					Degraded wetland - retention basin - clean	Site Preparation,				
33	2-41	9"N	5'51.43"W	\$3,990	Ş -	Otter Tail	water and native prairie establishment	Restoration	1.33	0	City	
		46°18'3.84	06°				Degraded wetland - retention basin - clean	Site Preparation,				
34	2-42	"N	5'54.41"W	\$4,230	ς.	Otter Tail	water and native prairie establishment	Restoration	1.41	0	City	
34	L 7L	14	J J7.71 VV	74,230	- ر	otter raii	water and native pranie establishment	Restoration	1.41		City	
		46°17'47.3	96°				Degraded wetland - retention basin - clean	Site Preparation,				
35	3-43	8"N	5'4.21"W	\$2,340	\$ -	Otter Tail	water and native prairie establishment	Restoration	0.78	0	City	
		46°17'51.7					Degraded wetland - retention basin - clean	Site Preparation,				
36	3-44	7"N	5'12.04"W	\$2,940	\$ -	Otter Tail	water and native prairie establishment	Restoration	0.98	0	City	
		46047154										
27	2.45	46°17'51.7		Ć1 F00	,	Ottor Tail	Degraded wetland - retention basin - clean	Site Preparation,		0	C:t.	
3/	3-45	5"N	5'12.04"W	\$1,500	\$ -	Otter Tail	water and native prairie establishment	Restoration	0.5	0	City	

		46°17'52.4	96°				Degraded wetland - retention basin - clean	Site Preparation,				
38	3-46	6"N	5'31.00"W	\$7,920	\$ -	Otter Tail	water and native prairie establishment	Restoration	2.64	0	City	
				, ,, , ,							,	
		46°18'5.61	96°				Lawn - Maintained monoculture converted to	Site Preparation,				
39	3-48	"N	4'15.89"W	\$1,710	\$ -	Otter Tail	native prairie	Restoration	0.57	0	City	
 	3 .0	1,	1 13.03 11	Ų1,710	Ψ	Otter run	native prairie	nestoration	0.57		City	
		46°18'17.7	96°				Lawn - Maintained monoculture converted to	Site Preparation,				
40	3-50	0"N	4'17.68"W	\$2,940	ς.	Otter Tail	native prairie	Restoration	0.98	0	City	
70	3 30	O IV	7 17.00 VV	72,540	<u> </u>	Otter rain	native prante	nestoration	0.50		City	
		46°18'6.66	96°				Lawn - Maintained monoculture converted to	Site Preparation,				
11	4-51	"N	4'12.32"W	\$2,700	Ċ.	Otter Tail	native prairie	Restoration	0.9	0	City	
41	4-31	IN	4 12.32 W	\$2,700	- ر	Otter raii	native prairie	Restoration	0.9		City	
		46°18'15.5	06°				Dograded watland retention begin clean	Cita Dranaration				
12	4-52	7"N	4'10.88"W	¢4 220	.	Otter Tail	Degraded wetland - retention basin - clean water and native prairie establishment	Site Preparation,	1.41	0	Ci+v	
42	4-52	46°18'15.3		\$4,230	Ş -	Otter raii		Restoration	1.41	U	City	
1,2	4.52			ć= 0=0	¢	Otton Toil	Lawn - Maintained monoculture converted to	Site Preparation,	1.05	0	C:t-	
43	4-53	4"N	3'4.89"W	\$5,850	\$ -	Otter Tail	native prairie	Restoration	1.95	U	City	
		46047154.5	0.00				Been ded to the decode of the	C'I - D I'				
١.,	4	46°17'51.5		44.250		- T 11	Degraded wetland - retention basin - clean	Site Preparation,	0.45	•	o.,	
44	4-54	8"N	3'0.91"W	\$1,350	Ş -	Otter Tail	water and native prairie establishment	Restoration	0.45	0	City	
			0.00					a				
		46°17'52.6		4			Lawn - Maintained monoculture converted to	Site Preparation,				
45	5-55	3"N	2'16.32"W	\$5,580	Ş -	Otter Tail	native prairie	Restoration	1.86	0	City	
		46°17'55.6					Lawn - Maintained monoculture converted to	Site Preparation,				
46	5-56	4"N	1'57.99"W	\$5,280	\$ -	Otter Tail	native prairie	Restoration	1.76	0	City	
		46°18'19.4					Lawn - Maintained monoculture converted to	Site Preparation,				
47	5-57	6"N	2'16.42"W	\$3,750	\$ -	Otter Tail	native prairie	Restoration	1.25	0	City	
		46°18'3.47					Lawn - Maintained monoculture converted to	Site Preparation,				
48	5-58	"N	1'26.50"W	\$5,460	\$ -	Otter Tail	native prairie	Restoration	1.82	0	City	
									T			
		46°17'3.19					Degraded wetland - retention basin - clean	Site Preparation,				
49	7-59	"N	6'8.52"W	\$3,000	\$ -	Otter Tail	water and native prairie establishment	Restoration	1	0	City	
		46°17'16.8					Degraded wetland - retention basin - clean	Site Preparation,				
50	7-60	0"N	6'5.35"W	\$5,790	\$ -	Otter Tail	water and native prairie establishment	Restoration	1.93	0	City	
		46°17'3.71	96°				Degraded wetland - retention basin - clean	Site Preparation,				
51	7-61	"N	6'21.48"W	\$330	\$ -	Otter Tail	water and native prairie establishment	Restoration	0.11	0	City	
					·							
		46°17'9.08	96°				Degraded wetland - retention basin - clean	Site Preparation,				
52	7-62	"N	6'52.15"W	\$7,500	\$ -	Otter Tail	water and native prairie establishment	Restoration	2.5	0	City	
	1			. , , , , ,			•	1				 1

											T 1
		46°17'5.04	96°				Degraded wetland - retention basin - clean	Site Preparation,			
52	7-63	"N	5'58.13"W	\$540	Ċ.	Otter Tail	water and native prairie establishment	Restoration	0.18	0 City	
55	7-03	IN	3 38.13 W	- 5540	- ڔ	Otter raii	water and native prairie establishment	Restoration	0.18	UCITY	 +
		1C0171C 11	oc°				Dograded waterd vetentian besing clean	Cita Dranavation			
	7.64	46°17'6.41		44.222		O "	Degraded wetland - retention basin - clean	Site Preparation,			
54	7-64	"N	6'2.27"W	\$1,200	Ş -	Otter Tail	water and native prairie establishment	Restoration	0.4	0 City	
		46°17'27	96°				Degraded wetland - retention basin - clean	Site Preparation,			
55	7-65	.18"N	6'29.20"W	\$3,930	\$ -	Otter Tail	water and native prairie establishment	Restoration	1.31	0 City	
			96°				Degraded wetland - retention basin - clean	Site Preparation,			
56	7-66	.74"N	6'23.02"W	\$2,010	\$ -	Otter Tail	water and native prairie establishment	Restoration	0.67	0 City	
		46°16'47	96° 4'58.				Lawn - Maintained monoculture converted to	Site Preparation,			
57	8-67	.55"N	45"W	\$2,220	\$ -	Otter Tail	native prairie	Restoration	0.74	0 City	
		46°17'7.	96° 4'30.				Lawn - Maintained monoculture converted to	Site Preparation,			
58	8-68	96"N	04"W	\$300	\$ -	Otter Tail	native prairie	Restoration	0.1	0 City	
							·				
		46°16'20.3	96°				Lawn - Maintained monoculture converted to	Site Preparation,			
59		5"N	4'47.29"W	\$5,790	\$ -	Otter Tail	native prairie	Restoration	1.93	0 City	
			_	1-,	<u> </u>						
		46°15'32.1	96°				Lawn - Maintained monoculture converted to	Site Preparation,			
60	12-72	6"N	2'59.80"W	\$25,770	\$ ₋	Otter Tail	native prairie	Restoration	8.59	0 City	
-		46°15'52.6		723,770	γ	Otter rain	Lawn - Maintained monoculture converted to	Site Preparation,	0.55	Olcity	
61	12-73	6"N	5'3.86"W	\$11,190	ć	Otter Tail	native prairie	Restoration	3.73	0 City	
01	12-73	UN	3 3.80 W	\$11,130	- ڔ	Otter raii	native planie	Restoration	3.73	UCITY	 +
		46°14'43.8	06°				Lawn - Maintained monoculture converted to	Sita Branaration			
62				ć2.040	ć	Otton Tail		Site Preparation,	0.67	0 6:4.	
62	18-74	9"N	1'58.93"W	\$2,010	Ş -	Otter Tail	native prairie	Restoration	0.67	0 City	
		46046142.2	0.60					C'. D			
		46°16'43.2		4			Lawn - Maintained monoculture converted to	Site Preparation,			
63	7-75		6'12.03"W	\$1,650	Ş -	Otter Tail	native prairie	Restoration	0.55	0 City	
		46°16'52.2					Lawn - Maintained monoculture converted to	Site Preparation,			
64	7-76	7"N	6'8.79"W	\$1,650	\$ -	Otter Tail	native prairie	Restoration	0.55	0 City	
		46°17'20.4					Lawn - Maintained monoculture converted to	Site Preparation,			
65	7-77	6"N	6'30.45"W	\$1,800	\$ -	Otter Tail	native prairie	Restoration	0.6	0 City	
		46°17'35.5	96°				Lawn - Maintained monoculture converted to	Site Preparation,			
66	7-78	3"N	6'6.61"W	\$1,680	\$ -	Otter Tail	native prairie	Restoration	0.56	0 City	<u> </u>
				_							
		46°17'35.9	96°				Lawn - Maintained monoculture converted to	Site Preparation,			
67	8-79	6"N	4'53.86"W	\$1,500	\$ -	Otter Tail	native prairie	Restoration	0.5	0 City	
		46°17'44.1	96°				Lawn - Maintained monoculture converted to	Site Preparation,			
68		5"N	2'58.40"W	\$4,380	Ś -	Otter Tail	native prairie	Restoration	1.46	0 City	
00	3 00	- 1	_ 30.∓0 W	7-,500	Y	Otter run	maure prante	nesteration	1.40	City	

		46°15'21.2	96°				Lawn - Maintained monoculture converted to	Site Preparation,					
69	7-81	2"N	3'3.31"W	\$8,190	\$ -	Otter Tail	native prairie	Restoration	2.73	0	City		
											•		
		46°16'48.8	96°				Lawn - Maintained monoculture converted to	Site Preparation,					
70	7-82	7"N	6'34.98"W	\$3,750	\$ -	Otter Tail	native prairie	Restoration	1.25	0	City		
		46°16'57.6	96°				Lawn - Maintained monoculture converted to	Site Preparation,					
71	7-83	4"N	6'51.35"W	\$3,000	\$ -	Otter Tail	native prairie	Restoration	1	0	City		
		46°16'52.6	96°				Lawn - Maintained monoculture converted to	Site Preparation,					
72	7-84	6"N	5'47.16"W	\$1,440	\$ -	Otter Tail	native prairie	Restoration	0.48	0	City		
		46°16'57.0	96°				Lawn - Maintained monoculture converted to	Site Preparation,					
73	8-85	6"N	4'32.84"W	\$540	\$ -	Otter Tail	native prairie	Restoration	0.18	0	City		
					_								
		46°16'57.0	96°				Lawn - Maintained monoculture converted to	Site Preparation,					
74	8-86	6"N	4'32.84"W	\$300	\$ -	Otter Tail	native prairie	Restoration	0.1	0	City		
		46°16'55.0	96°				Lawn - Maintained monoculture converted to	Site Preparation,					
75	8-87	6"N	4'18.71"W	\$600	\$ -	Otter Tail	native prairie	Restoration	0.2	0	City		
		46°16'58.5	96°				Lawn - Maintained monoculture converted to	Site Preparation,					
76	8-88	4"N	4'18.86"W	\$1,290	\$ -	Otter Tail	native prairie	Restoration	0.43	0	City		
		46°16'30.3					Lawn - Maintained monoculture converted to	Site Preparation,					
77	13-89	1"N	3'43.05"W	\$12,720	\$ -	Otter Tail	native prairie	Restoration	4.24	0	City		
		46°16'29.2					Lawn - Maintained monoculture converted to	Site Preparation,					
78	13-90	8"N	4'11.05"W	\$540	\$ -	Otter Tail	native prairie	Restoration	0.18	0	City		
		46°16'20.5					Lawn - Maintained monoculture converted to	Site Preparation,					
79	12-91	4"N	4'34.51"W	\$300	\$ -	Otter Tail	native prairie	Restoration	0.1	0	City	 	
		46°16'14.6		_			Lawn - Maintained monoculture converted to	Site Preparation,					
80	12-92	3"N	4'17.78"W	\$1,170	\$ -	Otter Tail	native prairie	Restoration	0.39	0	City	 	
								au - 5					
		46°16'14.6		4				Site Preparation,		_	6 ::		
81	12-93	3"N	4'17.78"W	\$570	\$ -	Otter Tail	native prairie	Restoration	0.19	0	City	 	
		46°16'9.42		40		a =	Lawn - Maintained monoculture converted to	Site Preparation,					
	12-94	"N	5'2.45"W	\$20,460 \$		Otter Tail	native prairie	Restoration	6.82	0	City	 	
NO	TES:												

Attachment D. Additional Work Plan Information for Acquisition, Easements, and Restoration

Acquisition/Restoration Information:

The information to be included in this section is to help fulfill specific requirements pertaining to fee title acquisition, conservation easement acquisition, and restoration efforts completed using Environment and Natural Resources Trust Fund dollars. More detailed information explaining these requirements is available in separate documents that are available on the "Project Manager Info" page of the LCCMR website under "Requirements for ENRTF Land Acquisitions and Restorations": http://www.lccmr.leg.mn/pm_info/manager_info_index.html. Please fill out the relevant portions below. Please delete any sections that do not apply to your project. For example, if your project only involves fee title acquisition, answer all five items under fee title acquisition and then delete all of the text for the portions relating to conservation easement acquisition and restoration.

Fee Title Acquisition

- 1. Describe the selection process for identifying and including proposed parcels on the parcel list, including explanation of the criteria and decision-making process used to rank and prioritize parcels.
- 2. List all adopted state, regional, or local natural resource plans in which the lands included in the parcel list are identified. Include a link to the plan if one is available.
- 3. For any parcels acquired in fee title, a restoration and management must be prepared. Summarize the components and expected outcomes of restoration and management plans for parcels acquired by your organization, how these plans are kept on file by your organization, and overall strategies for long-term plan implementation, including how long-term maintenance and management needs of the parcel will be financed into the future.
- 4. For each parcel to be conveyed to a State of Minnesota entity (e.g., DNR) after purchase, provide a statement confirming that county board approval will be obtained.
- 5. If applicable (see M.S. 116P.17), provide a statement confirming that written approval from the DNR Commissioner will be obtained 10 business days prior to any final acquisition transaction.

Conservation Easement Acquisition

- 1. Describe the selection process for identifying and including proposed parcels on the parcel list, including explanation of the criteria and decision-making process used to rank and prioritize parcels.
- 2. List all adopted state, regional, or local natural resource plans in which the lands included in the parcel list are identified. Include a link to the plan if one is available.
- 3. For any conservation easement acquired, a restoration and management must be prepared. Summarize the components and expected outcomes of restoration and management plans for parcels acquired by your organization, how these plans are kept on file by your organization, and overall strategies for long-term plan implementation, including how long-term maintenance and management needs of the parcel will be financed into the future.
- 4. For each parcel to be conveyed to a State of Minnesota entity (e.g., DNR) after purchase, provide a statement confirming that county board approval will be obtained.
- 5. If applicable (see M.S. 116P.17), provide a statement confirming that written approval from the DNR Commissioner will be obtained 10 business days prior to any final acquisition transaction. A copy of the written approval should be provided to LCCMR.

- 6. Provide a statement addressing how conservation easements will address specific water quality protection activities, such as keeping water on the landscape, reducing nutrient and contaminant loading, protecting groundwater, and not permitting artificial hydrological modifications.
- 7. Describe the long-term monitoring and enforcement program for conservation easements acquired on parcels by your organization, including explanations of the process used for calculating conservation easement monitoring and enforcements costs, the process used for annual inspection and reporting on monitoring and enforcement activities, and the process used to ensure perpetual funding and implementation of monitoring and enforcement activities.

Restoration

1. Provide a statement confirming that all restoration activities completed with these funds will occur on land permanently protected by a conservation easement or public ownership.

All of the proposed restoration sites are located public land.

2. Summarize the components and expected outcomes of restoration and management plans for the parcels to be restored by your organization, how these plans are kept on file by your organization, and overall strategies for long-term plan implementation.

Each of the proposed sites will have its own set of records laying out baseline conditions, site preparation needs, and restoration strategy and implementation. Wildlife Forever will keep files accessible in our records.

A new Prairie to the People long-term management plan and expansion protocol will be developed as a part of the LCCMR grant. A committee of prairie experts and local stakeholders will be assembled to create this long-term protocol.

3. Describe how restoration efforts will utilize and follow the Board of Soil and Water Resources "Native Vegetation Establishment and Enhancement Guidelines" in order to ensure ecological integrity and pollinator enhancement.

The Native Vegetation Establishment and Enhancement Guidelines by BWSR will be used as a reference to determine native species composition at restoration sites based on each sites specific hydrologic and geographic conditions. In addition, local ecotype seed stock will be used to restore each site to match the remnant prairies close by.

4. Describe how the long-term maintenance and management needs of the parcel being restored with these funds will be met and financed into the future.

Each of the proposed restoration sites will be maintained by the City of Fergus Falls. Currently, each of these sites are maintained regularly as monoculture green spaces but as soon as we are able to restore these areas, the city maintenance will continue but in a different way (eg. burning/weeding instead of mowing/fertilizer/pesticides).

5. Describe how consideration will be given to contracting with Conservation Corps of Minnesota for any restoration activities.

The Conservation Corps of Minnesota will be contacted among other contractors through a competitive bidding process. Conservation Corps crews may also be able to assist another contractor is needed.

6. Provide a statement indicating that evaluations will be completed on parcels where activities were implemented both 1) initially after activity completion and 2) three years later as a follow-up. Evaluations should analyze improvements to the parcel and whether goals have been met, identify any problems with the implementation, and identify any findings that can be used to improve implementation of future restoration efforts at the site or elsewhere.

Site visits will be conducted regularly to ensure successful establishment of each of the restorations. To ensure our goals are met we will conduct an evaluation after the activity completion as well as three years later. Findings will help guide future restorations as the program expands.

Page 13 of 14 05/12/2019 ENRTF ID: 208-F



Environment and Natural Resources Trust Fund (ENRTF) 2020 Main Proposal Template

Project Manager Qualifications and Organization Description

Dane M. Huinker, Principle Investigator/Project Manager

Dane Huinker is the Conservation Program Manager for Wildlife Forever. He has been working to restore native plant communities with public and private landowners for over 6 years with a variety of organizations: Luther College Land Stewardship, Iowa Natural Heritage Foundation, Conservation Corps of Minnesota and Iowa, U.S. Fish and Wildlife Service, Jackson Soil and Water Conservation District, and most recently with Wildlife Forever. With Wildlife Forever he has worked extensively in the West Central Minnesota region restoring hundreds of acres of native prairie and wetland habitats through collaboration with the Minnesota DNR, U.S. Fish and Wildlife Service and the United Prairie Foundation. He is a certified Conservation Easement Monitor with the Minnesota Land Trust, holds FFT2 Wildland Firefighting Certification, and is a Minnesota Certified Pesticide Applicator.

Wildlife Forever's mission is to conserve America's wildlife heritage through conservation education, preservation of habitat and management of fish and wildlife. As a non-profit, 501c3 charity, for over 30 years, Wildlife Forever's supporters have donated millions of dollars in all 50 states plus Canada, to conduct fish, game and habitat conservation projects. By investing resources on the ground, recent audits reveal 94% of every dollar supports our conservation mission. To learn more about the award-winning programs, including work to engage America's youth, visit www.WildlifeForever.org.

1